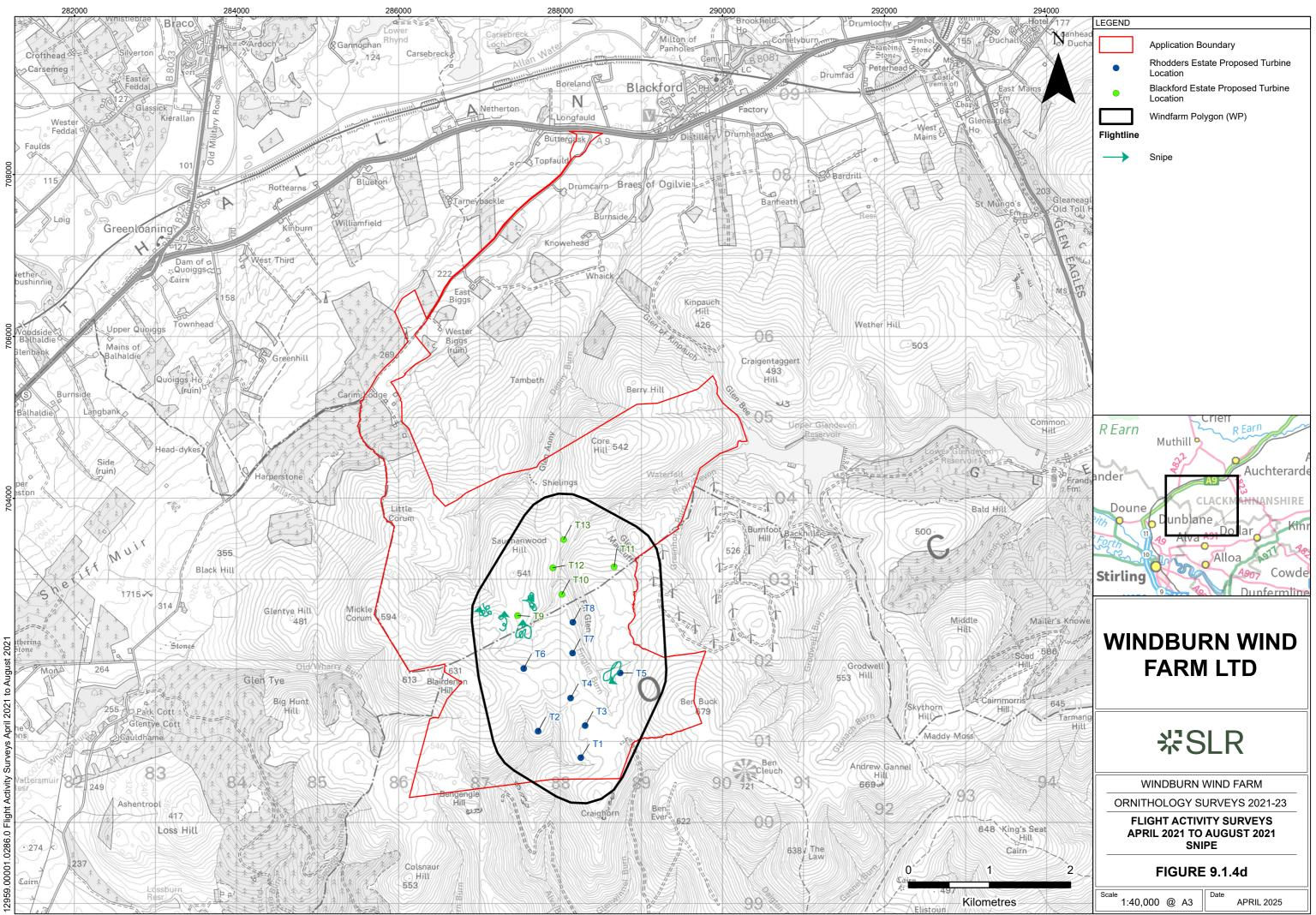
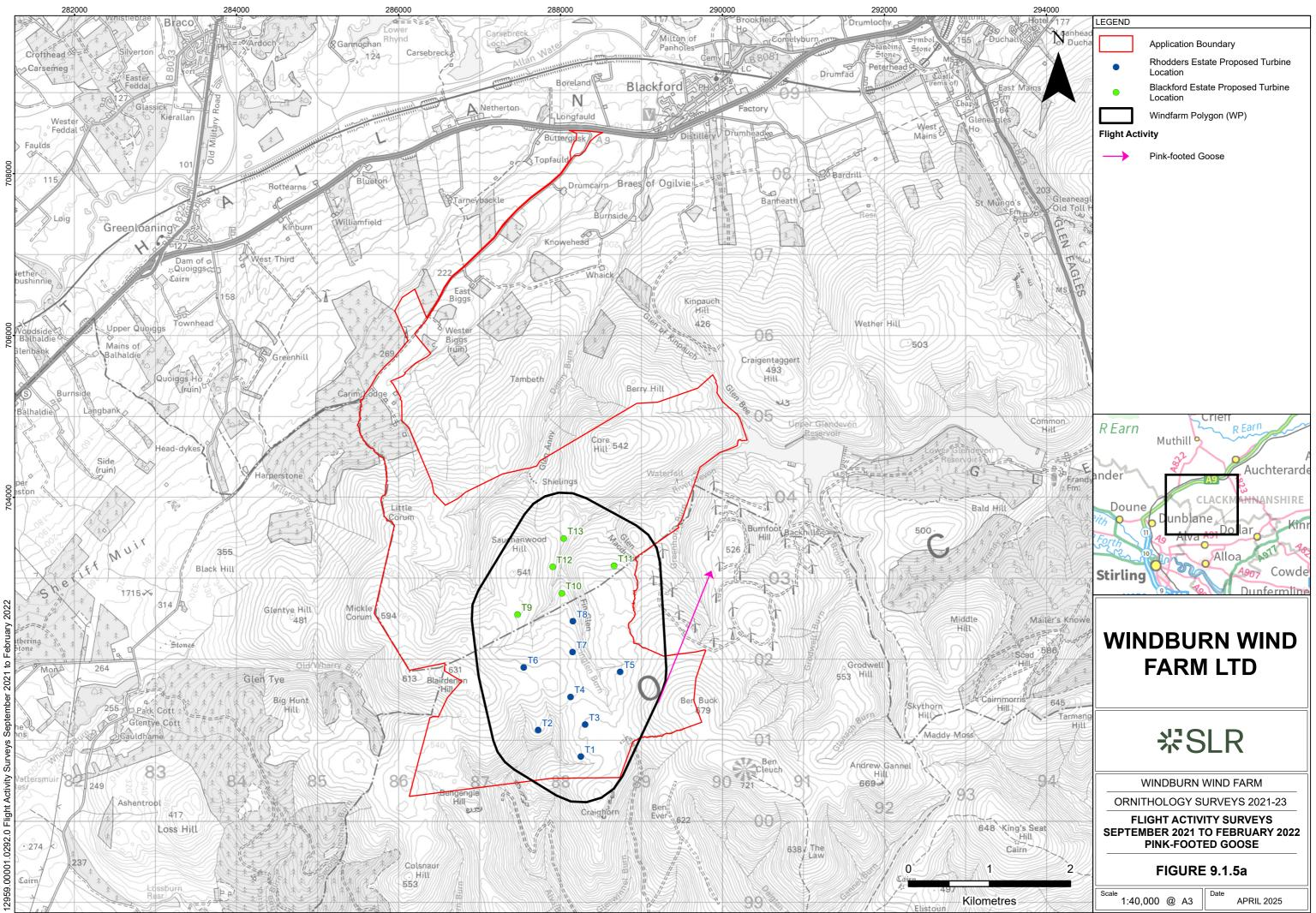
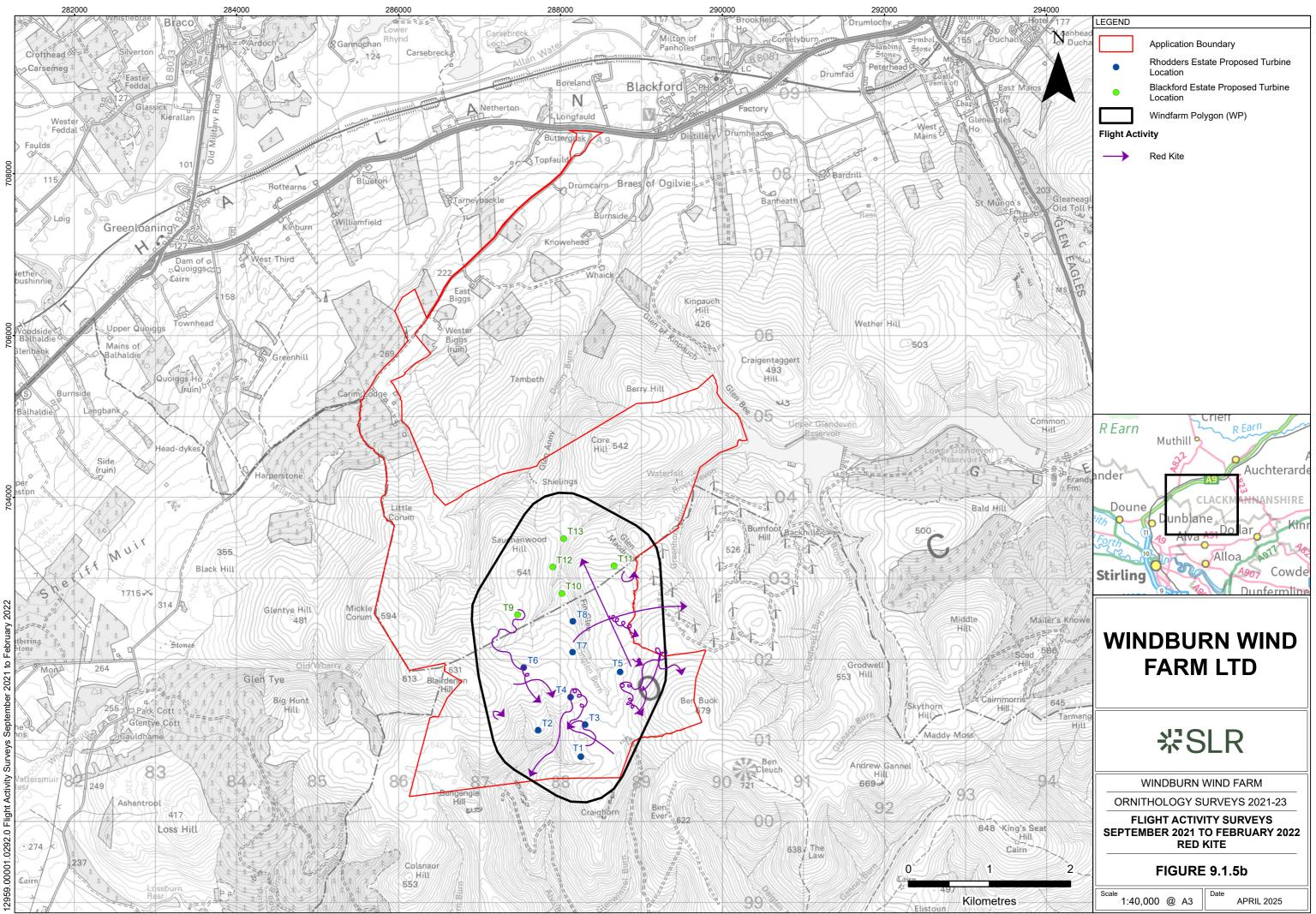


© Crown copyright and database rights (2025) Ordnance Survey AC0000808122.



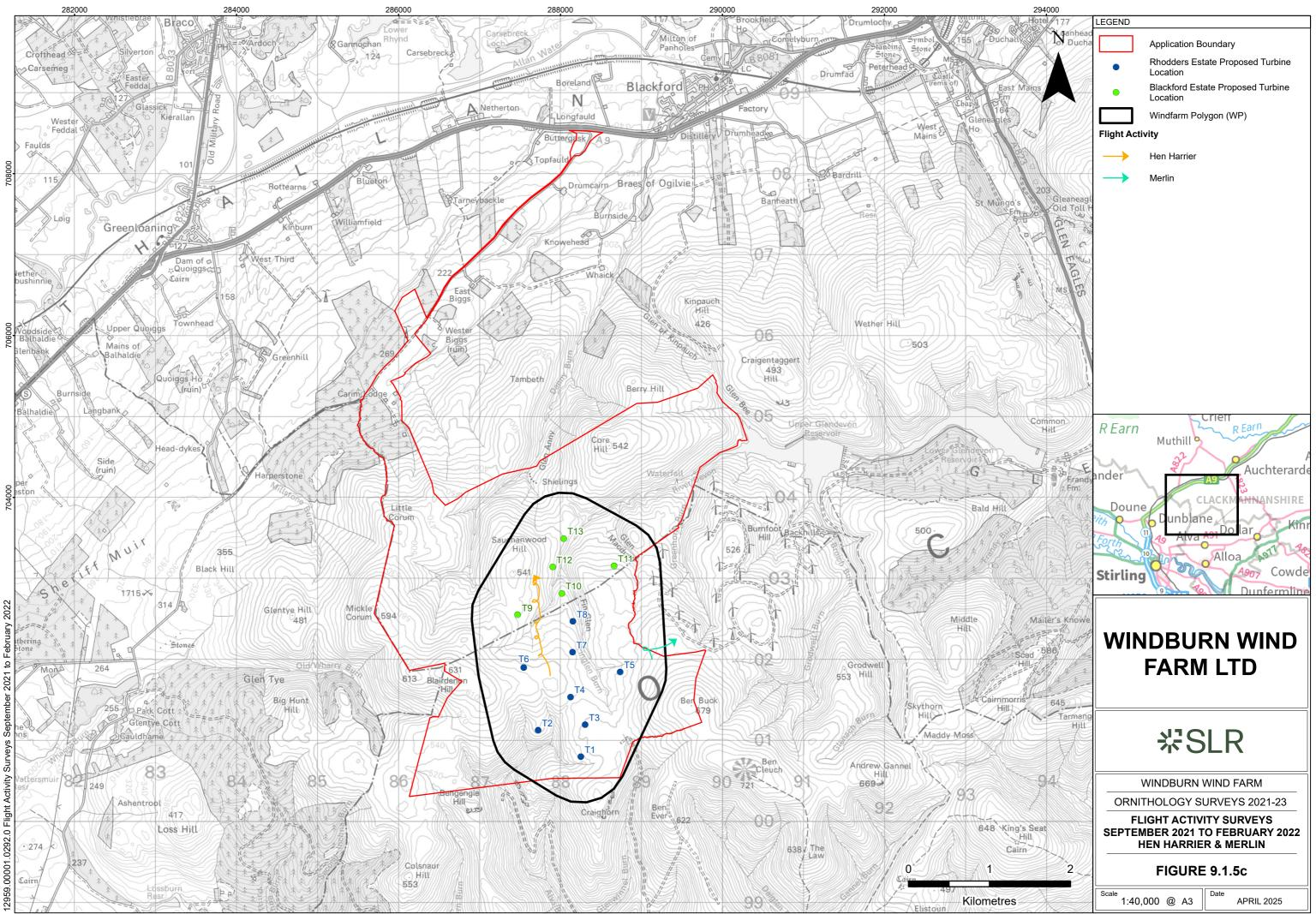
© Crown copyright and database rights (2025) Ordnance Survey AC0000808122.





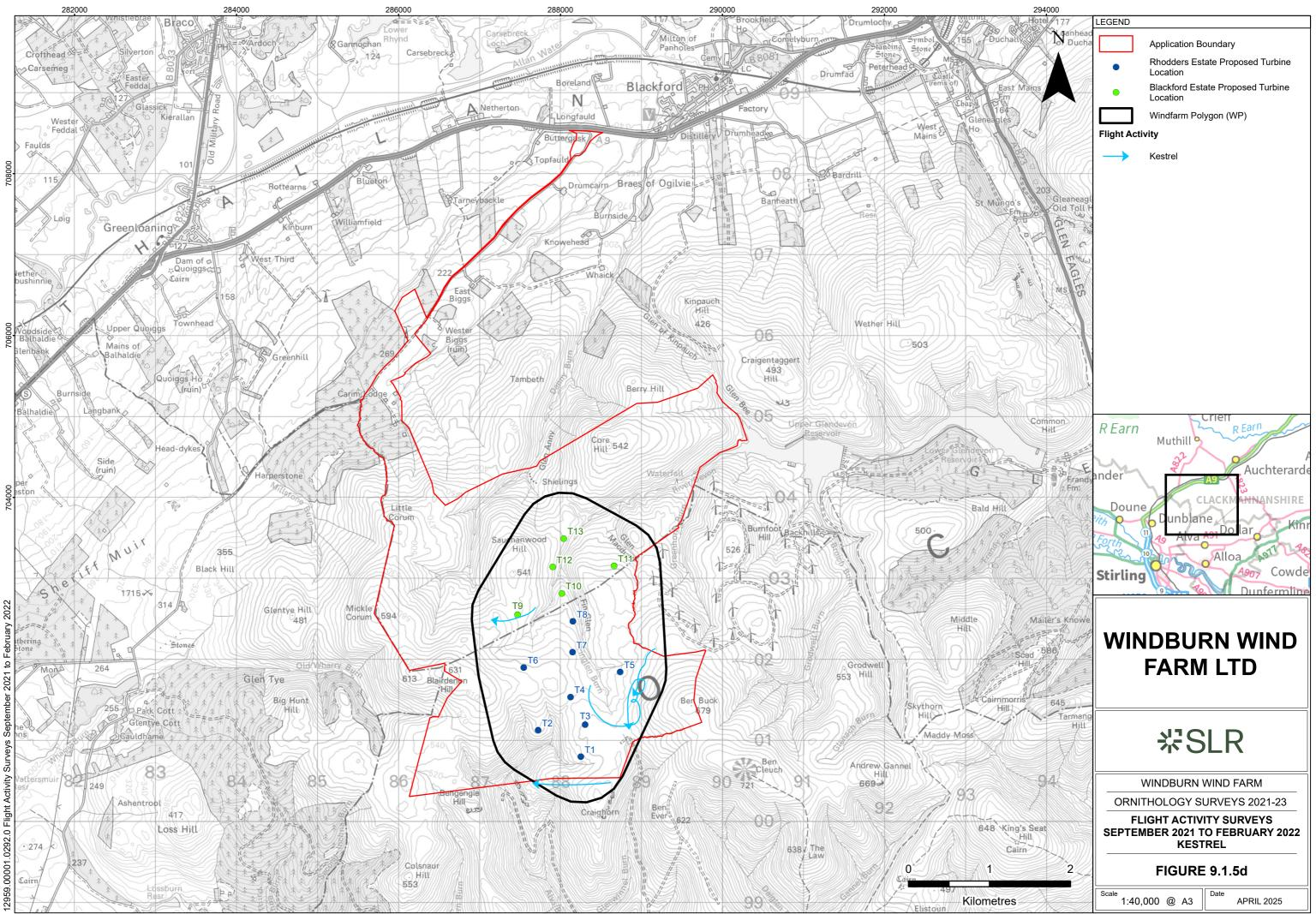
© Crown copyright and database rights (2025) Ordnance Survey AC0000808122.

© This drawing and its content are the copyright of SLR Consulting Ltd and may not be reproduced or amended except by prior written permission. SLR Consulting Ltd accepts no liability for any amendments made by other persons.

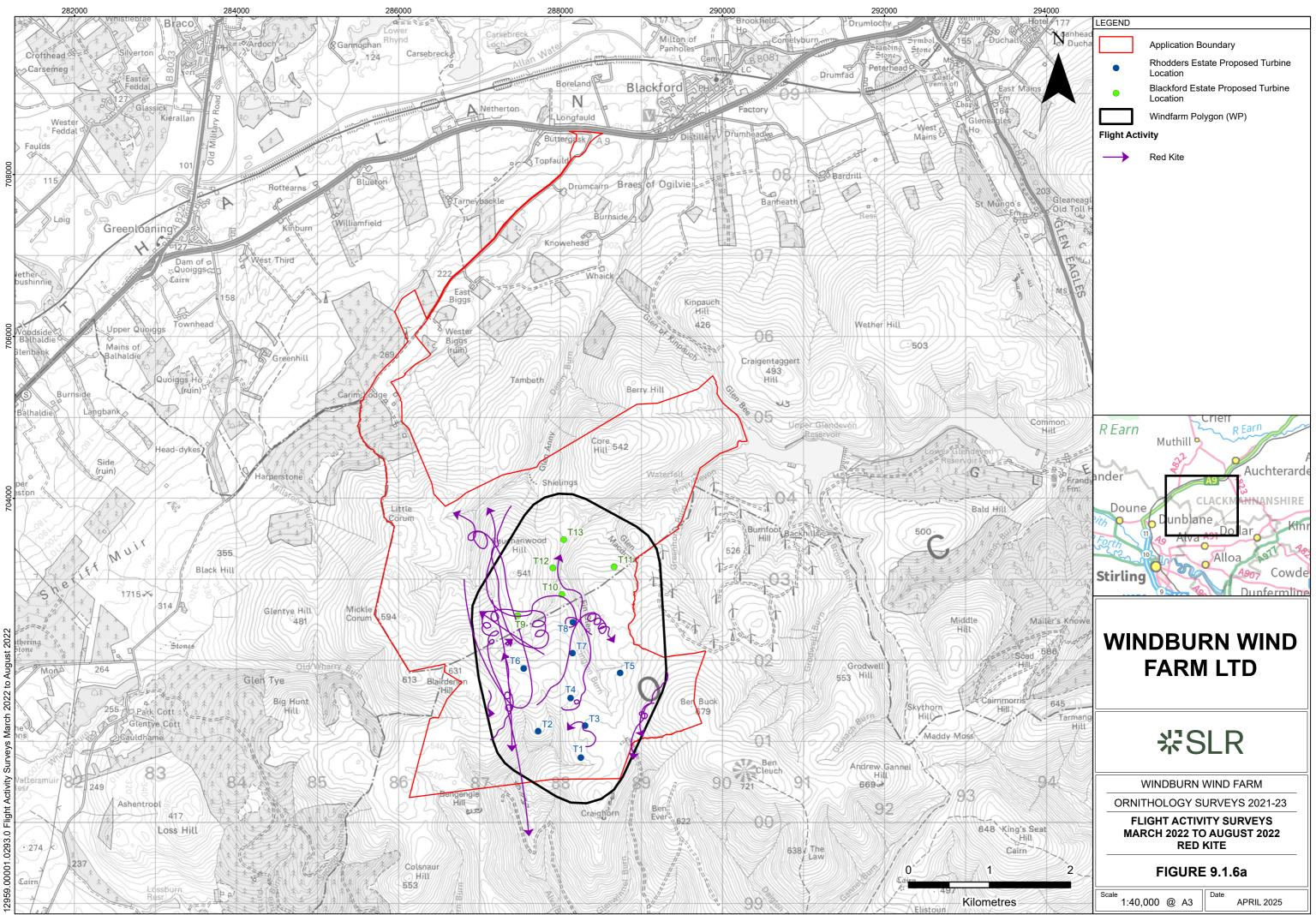


© Crown copyright and database rights (2025) Ordnance Survey AC0000808122.

© This drawing and its content are the copyright of SLR Consulting Ltd and may not be reproduced or amended except by prior written permission. SLR Consulting Ltd accepts no liability for any amendments made by other persons.



© Crown copyright and database rights (2025) Ordnance Survey AC0000808122.



© Crown copyright and database rights (2025) Ordnance Survey AC0000808122.